LOCKDOWN

MAPPING MEMORIES



This resource pack is aimed to support discussion and map making during the workshop. Feel free to show these digitally on a screen or as printouts; either black and white or in colour. You are also very welcome to use your own related images and sources. There are recommended points throughout the workshop plan where these resources could be introduced, but they can be used in any way that suits your group.

These can be handed out to members of the group:

What can you smell?

What can you touch?

What can you taste?

What can you hear?





Short walk prompt cards

These can be handed out to members of the group:

How does your body feel?

Look closely.

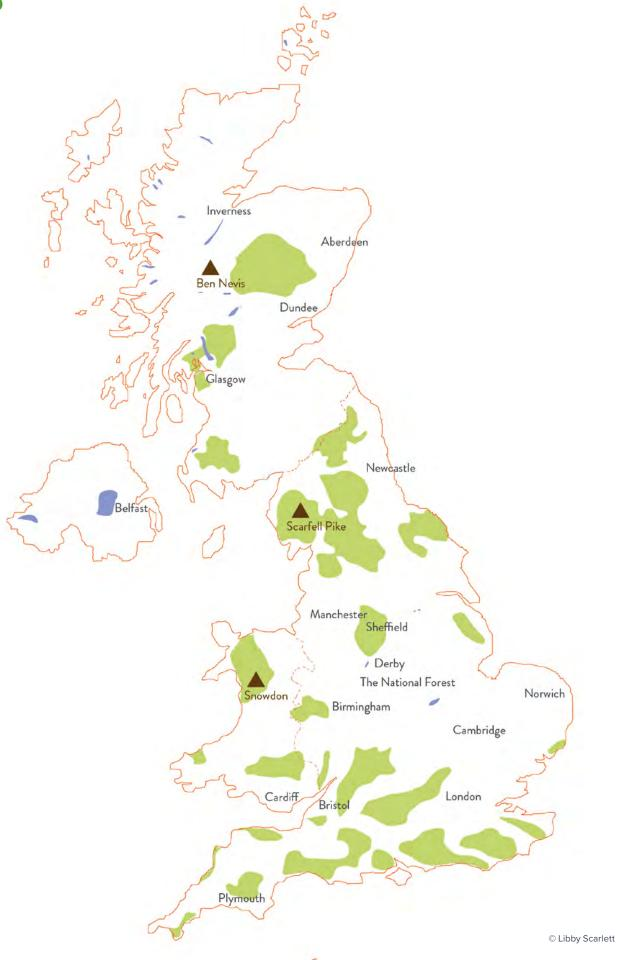
Can you mimic the shape of something you see?

How would you describe the atmosphere?





UK Map











Desert Flowers



DESERT FLOWERS

AN 8 DAY WALK ON THE HIGH DESERT IN AND AROUND THE HEXIE MOUNTAINS


JOSHUA TREE SOUTHERN CALIFORNIA 1987

© Richard Long. All Rights Reserved, DACS 2023.





Sketchbook page







Gravitation





© Barbara & Michael Leisgen, Courtesy Galerie Maus Contemporary





Tourist & Leisure Information



Art gallery (notable / important)



Boat hire



Boat trips



Building of historic interest



Cadw



Camp site



Camping and caravan site



Caravan site



Castle or fort



Cathedral or abbey



Country park



Craft centre



Cycle hire



Cycle trail



English Heritage



Fishing



Garden or arboretum



Golf course or links



Heritage centre



Historic Scotland



Horse riding



Information centre



Information centre, seasonal



Mountain bike trail



Museum



National Trust



Nature reserve



Other tourist feature



Parking



Park and ride, all year



Park and ride, seasonal



Phone; public, emergency



Picnic site



Preserved railway



Public house(s)



Public toilets



Recreation, leisure or sports centre



Slipway



Theme or pleasure park



Viewpoint



Visitor centre



Walks or trails



Water activities (board)



Water activities (paddle)



Water activities (powered)



Water activities (sailing)



Watersports centre (multi-activity)



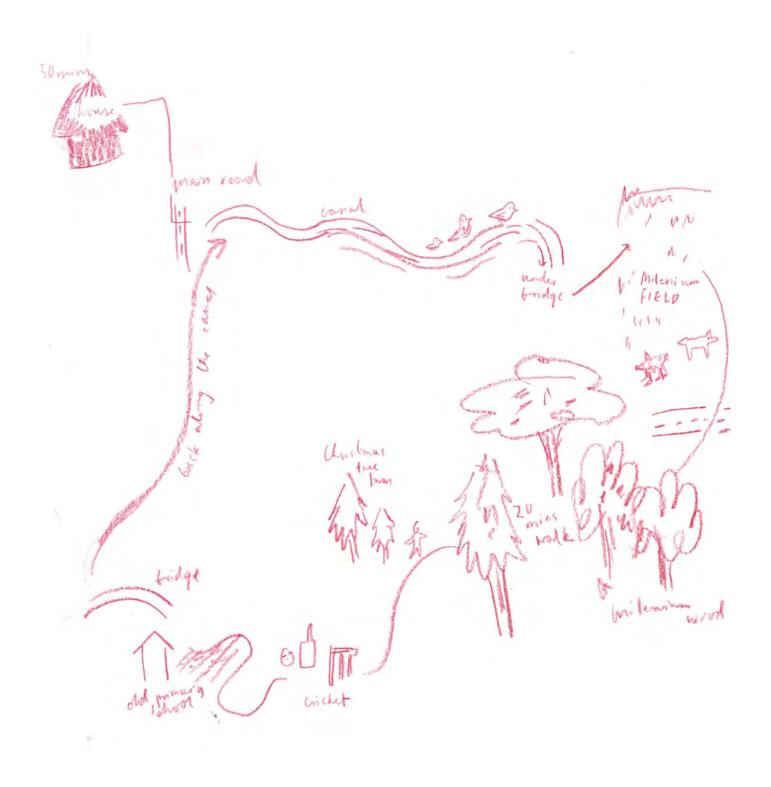
World Heritage site / area







Hand-drawn Map Example 1

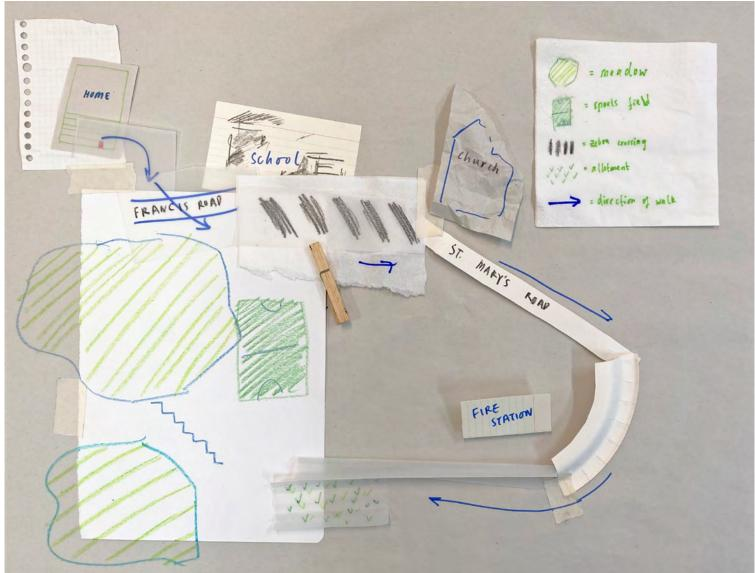


© Amy Leung and Libby Scarlett





Collage Map Example

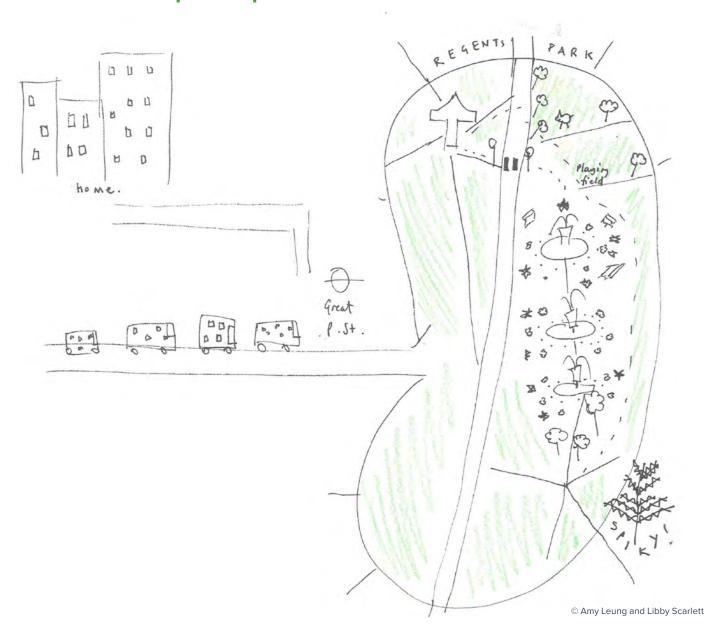








Hand-drawn Map Example 2



Additional resources and support: Links to artist films

- > Rhiannon Hunter South Facing Garden, 8m 25s © Rhiannon Hunter Overnight South Facing Garden, 30m00s Install trailer of South Facing Garden and Overnight South Facing Garden, 59s https://vimeo.com/730776882
- > Adam Moore Diaphanous (2022). 2m 37s © Adam Moore Commissioned by Ingestre Orangery, funded by Arts Council England. https://adammoorecreate.com/pleasureground
- > Lucy Vann Walk in the Park, 1m 10s © Lucy Vann https://vimeo.com/18249885



